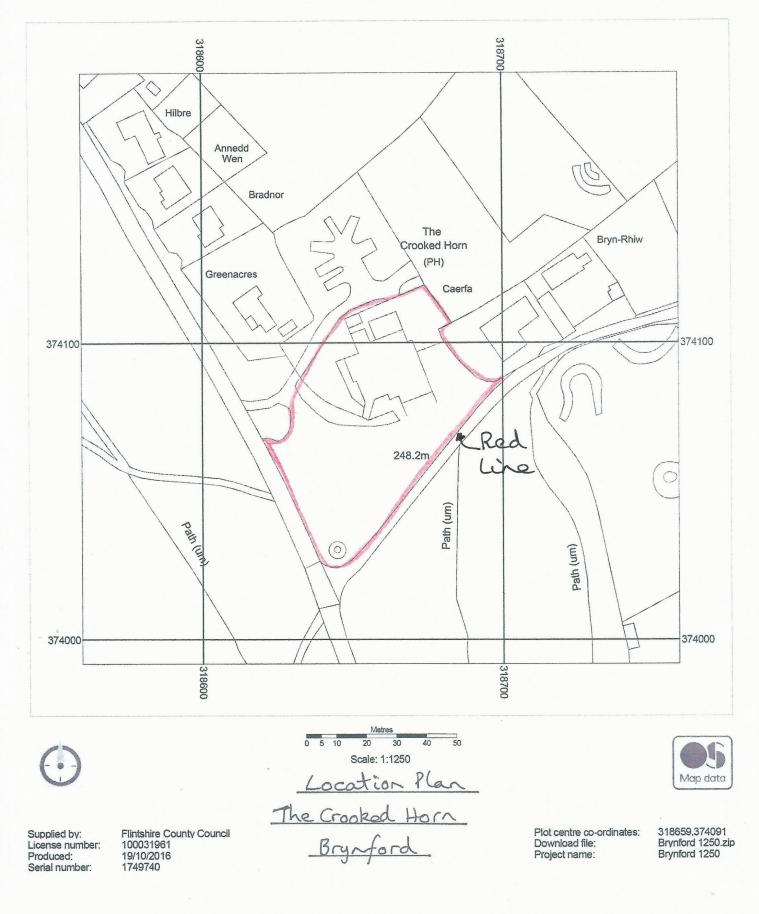


OS Plan B&W

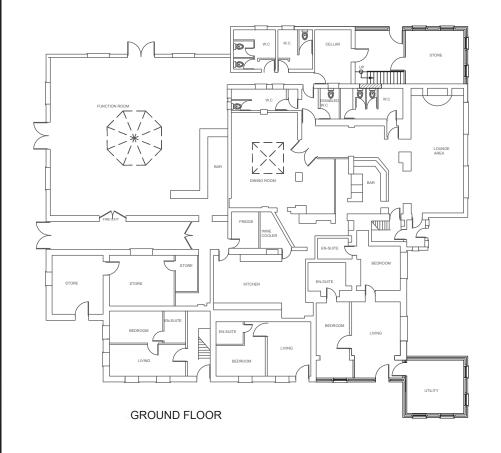
NATIONAL MAP CENTRE



Produced from the Ordnance Survey National Geographic Database and incorporating survey revisions available at this date. © Crown copyright 2016. Reproduction in whole or in part is prohibited without prior permission of the Ordnance Survey. Ordnance Survey and the OS symbol are trade marks. The representation of a road, track or path is no evidence of a right of way. The representation of features as line is no evidence of a property boundary.









All Site Dimensions To Be Checked This Drawing Is Copyright Of ALI.LTD 2020

This drawing must be read with and checked against all relevant Engineers and Architects drawing and all other specialist information provided. Do not scale. Only figured dimensions to be worked to, at measurements to be checked on site. Any discrepancies are to be reported as proposed was based on plansifinessurements provided by client and estimations of existing site leatures and may need to be writed by survey.

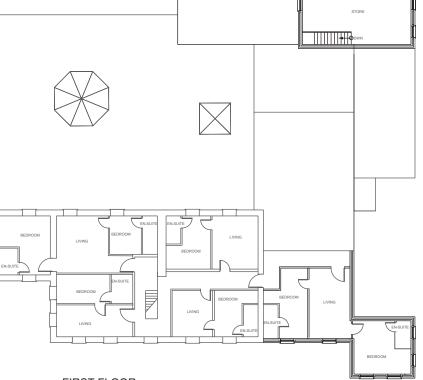
FLOOR PLANS

REV: B

The Crooked Horn, Brynford, Holywell CH8 8AX SCALE 1:200 @ A3

DrawingNumber: DP/AO/69/07 Produced by M.Owen

Issue Date JUNE 2020



FIRST FLOOR



PROPOSED FRONT ELEVATION

Do Not Scale This Drawing.

All Site Dimensions To Be Checked This Drawing Is Copyright Of ALI.LTD 2020

This drawing must be read with and checked spainst all relevant Engineers and Architects drawings and all other specialist Information provided Do not scale. Only figured dimensions to be worked to all measurements to be checked on site. Any discrepancies are to be reported as proposals was based on plans/measurements provided by client and estimations of easting alle features and may need to be verified by survey.

PROPOSED ELEVATIONS

The Crooked Horn, Brynford, Holywell CH8 8AX SCALE 1:100 @ A3

DrawingNumber: DP/AO/69/05 Produced by M.Owen Issue Date APRIL 2021 REV: D

d by M.Owen



PROPOSED REAR ELEVATION

Do Not Scale This Drawing.

All Site Dimensions To Be Checked This Drawing Is Copyright Of ALI.LTD 2020

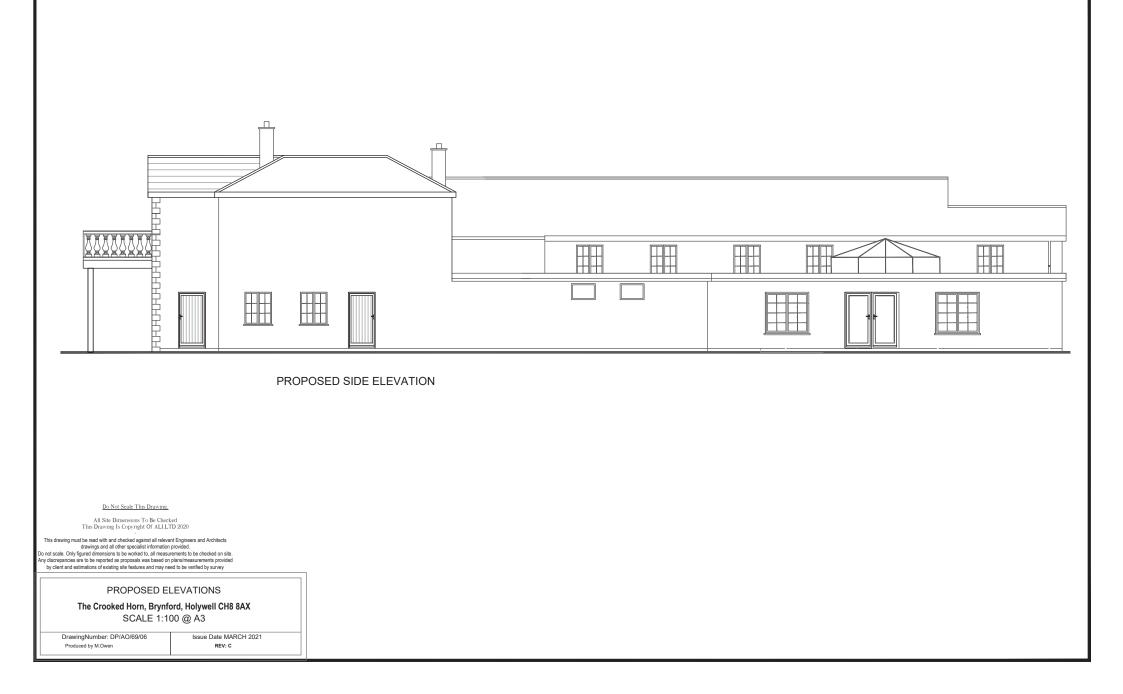
PROPOSED ELEVATIONS

The Crooked Horn, Brynford, Holywell CH8 8AX SCALE 1:100 @ A3

DrawingNumber: DP/AO/69/07 I Produced by M.Owen

Issue Date APRIL 2021 REV: D

8AX





PROPOSED SIDE ELEVATION

Do Not Scale This Drawing.

All Site Dimensions To Be Checked This Drawing Is Copyright Of ALI.LTD 2020

This drawing must be read with and checked spainst all relevant Engineers and Architects drawings and all other specialist Information provided Do not scale. Only figured dimensions to be worked to all measurements to be checked on site. Any discrepancies are to be reported as proposals was based on plans/measurements provided by client and estimations of easting alle features and may need to be verified by survey.

PROPOSED ELEVATIONS

The Crooked Horn, Brynford, Holywell CH8 8AX SCALE 1:100 @ A3

DrawingNumber: DP/AO/69/08 Produced by M.Owen Issue Date MARCH 2021 REV: C

